

India Meteorological Department (Ministry of Earth Sciences)

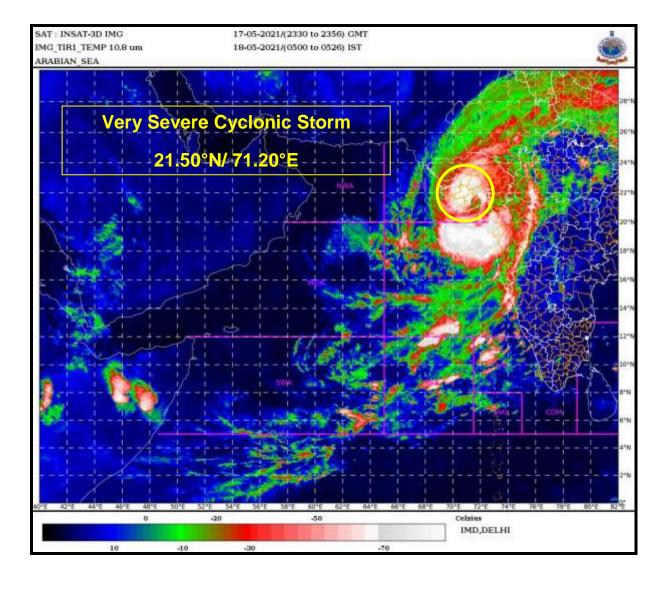
HOURLY UPDATE ON VERY SEVERE CYCLONIC STORM '**TAUKTAE**' OVER NORTHEAST ARABIAN SEA

BULLETIN NO. 20

DATE: 18-05-2021 TIME OF ISSUE: 0630 HRS IST

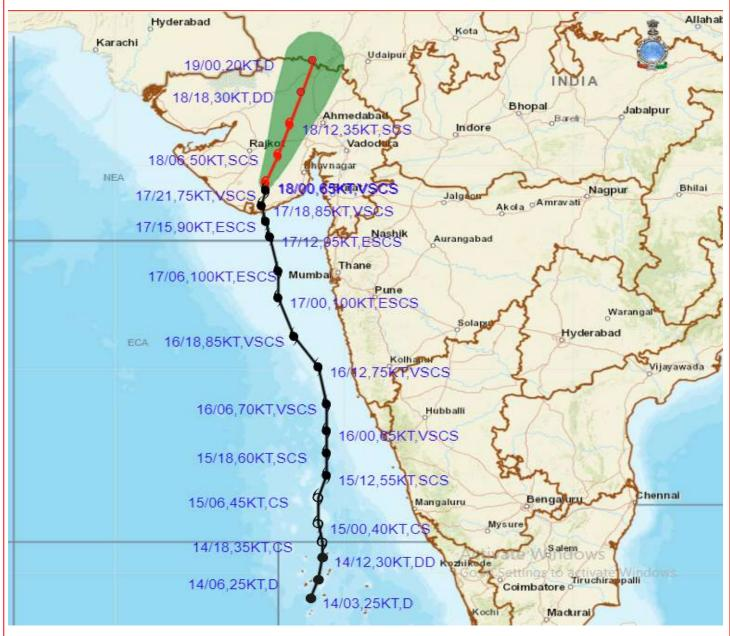
DATE/TIME (IOT) OF	DAGED ON 40 OF 2004 (2500 HDQ 10T)		
DATE/TIME (IST) OF	BASED ON 18-05-2021 (0530 HRS IST)		
OBSERVATION			
LOCATION	THE VERY SEVERE CYCLONIC STORM 'TAUKTAE' LAY		
LATITUDE/LONGITUDE	CENTRED AT 0530 HRS IST OF 18 TH MAY 2021 OVER		
	SAURASHTRA, NEAR LAT. 21.50°N AND LONG. 71.20°E, ABOUT		
	95 KM NORTH-NORTHEAST OF DIU AND 10 KM SOUTH OF AMRELI.		
CURRENT INTENSITY	115-125 KMPH GUSTING TO 135 KMPH		
NEAR CENTRE			
PAST MOVEMENT	VERY SEVERE CYCLONIC STORM 'TAUKTAE' MOVED NORTH- NORTHEAST WARDS WITH A SPEED OF 11 KMPH DURING PAST 06 HOURS.		
FORECAST MOVEMENT	IT WOULD MOVE NORTH-NORTEAST WARDS AND WEAKEN		
AND INTENSITY	GRADUALLY INTO A SEVERE CYCLONIC STORM DURING NEXT		
	03 HOURS.		
	LIGHT TO MODERATE RAINFALL AT MOST PLACES WITH		
FORECAST RAINFALL	HEAVY TO VERY HEAVY FALLS AT A FEW PLACES AND		
	EXTREMELY HEAVY FALLS AT ISOLATED PLACES VERY LIKELY		
	OVER GUJARAT REGION AND HEAVY TO VERY HEAVY FALLS &		
	EXTREMELY HEAVY FALLS AT ISOLATED PLACES VERY LIKELY		
	OVER SAURASHTRA ON 18 TH MAY. ISOLATED HEAVY TO VERY		
	HEAVY RAINFALL ALSO LIKELY OVER KUTCH DURING THE		
	SAME PERIOD.		
FORECAST WIND SPEED	GALE WINDS SPEED REACHING 115-125 KMPH GUSTING TO		
(KMPH)	135 KMPH LIKELY TO PREVAIL ALONG & OFF GUJARAT COAST		
	AMRELI, BHAVNAGAR, BOTAD; 100-120 KMPH GUSTING TO 120		
	KMPH OVER DIU, GIR SOMNATH, JUNAGARH, SURENDRA		
	NAGAR, RAJKOT, KHEDA, BHARUCH, ANAND, SOUTH		
	AHMEDABAD AND 70-80 KMPH GUSTING TO 80 KMPH OVER		
	JAMNAGAR, PORBANDAR, RAJKOT & MORBI TILL MORNING OF 18 TH AND GRADUALLY DECREASE THEREAFTER.		
	SQUALLY WIND SPEED REACHING 50-60 KMPH GUSTING TO 70		
	KMPH LIKELY TO PREVAIL ALONG & OFF DADRA, NAGAR		
	MINIFIT LINELT TO FREVAIL ALOING & OFF DADRA, MAGAR		

HAVELI, DAMAN, VALSAD, NAVSARI, SURAT, SURENDRA
NAGAR DISTRICTS AND 40-50 KMPH GUSTING TO 60 KMPH
OVER DEVBHOOMI DWARKA & KUTCH TILL MORNING OF 18 TH
AND GRADUALLY DECREASE THEREAFTER.
TIDAL WAVE ABOVE ASTRONOMICAL TIDE IS LIKELY TO
INUNDATE COASTAL AREAS DURING NEXT 03 HOURS, AS PER
DETAILS BELOW:
ABOUT 2-3 METER (M) OVER ANAND, AMRELI, GIR SOMNATH,
DIU & BHAVNAGAR, 1-2 M OVER BHARUCH, SOUTHERN PARTS
OF AHMEDABAD DURING NEXT 03 HOURS.
ISOLATED HEAVY RAINFALL LIKELY OVER NORTH KONKAN
DURING NEXT 06 HOURS.
GALE WIND SPEED REACHING 50-60 GUSTING TO 70 KMPH
ALONG & OFF EXTREME NORTH MAHARASHTRA COAST AND
SPEED REACHING 40-50 GUSTING TO 60 KMPH ALONG & OFF
REMAINING PARTS OF NORTH MAHARASHTRA COAST DURING
NEXT 06 HOURS.
WIND REPORTED AT 0530 HOURS IST OF 18.05.2021:
BHAVNAGAR: 74 KMPH, PORBANDAR: 74 KMPH AND AMRELI: 83
KMPH.
RAINFALL IN CM (REPORTED DURING 0830 HOURS IST OF
17.05.2021 TO 0530 HOURS IST OF 18.05.2021): SURAT- 7.7,
AMRELI – 10.0 AND BHAVNAGAR- 4.7.





OBSERVED AND FORECAST TRACK ALONGWITH CONE OF UNCERTAINTY OF VERY SEVERE CYCLONIC STORM "TAUKTAE" OVER SAURASHTRA BASED ON 0000 UTC OF 18^{TH} MAY, 2021



DATE/TIME IN UTC IST=UTC + 0530

L: LOW PRESSURE AREA

WML: WELL MARKED LOW PRESSURE AREA

D: DEPRESSION (17-27 KT)

DD: DEEP DEPRESSION (28-33 KT) CS: CYCLONIC STORM (34-47 KT)

SCS: SEVERE CYCLONIC STORM (48-63KT)

VSCS: VERY SEVERE CYCLONIC STORM (64-89 KT)

ESCS: EXTREMELY SEVERE CYCLONIC STORM (90-119 KT)

SuCS: SUPER CYCLONIC STORM (≥ 120 KT)

LESS THAN 34 KT

9 34.47 KT

→ ≥ 48 KT

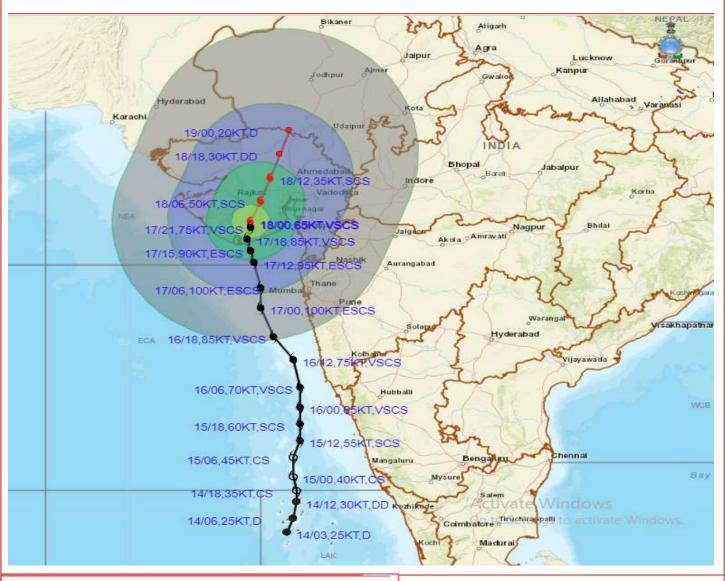
OBSERVED TRACK

FORECAST TRACK

CONE OF UNCERTAINTY



OBSERVED AND FORECAST TRACK ALONGWITH CONE OF UNCERTAINTY OF VERY SEVERE CYCLONIC STORM "TAUKTAE" OVER SAURASHTRA BASED ON 0000 UTC OF 18TH MAY, 2021



DATE/TIME IN UTC IST=UTC + 0530

L: LOW PRESSURE AREA

WML: WELL MARKED LOW PRESSURE AREA

D: DEPRESSION (17-27 KT)
DD: DEEP DEPRESSION (28-33 KT)

CS: CYCLONIC STORM (34-47 KT)

SCS: SEVERE CYCLONIC STORM (48.63KT)

VSCS: VERY SEVERE CYCLONIC STORM (64-89 KT)

ESCS: EXTREMELY SEVERE CYCLONIC STORM (90-119 KT)

SuCS: SUPER CYCLONIC STORM @ 120 KT)

LESS THAN 34 KT

34.47 KT

≥ 48 KT

OBSERVED TRACK
FORECAST TRACK

CONE OF UNCERTAINTY

AREA OF MAXIMUM SUSTAINED WIND SPEED:

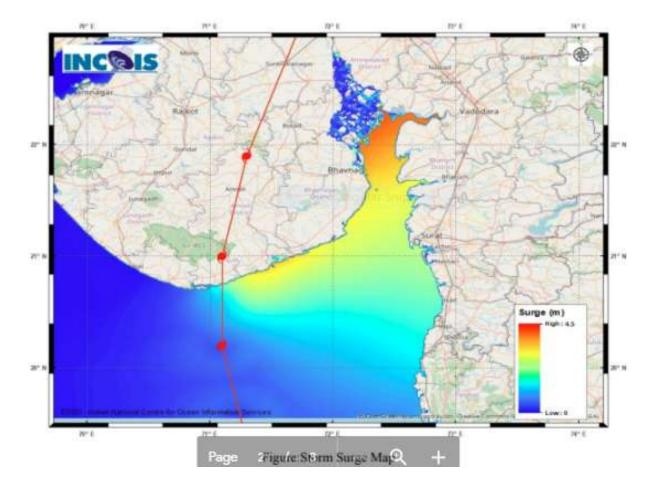
28-33 KT (52-61 KMPH)

34-49 KT (62-91 KMPH) 50-63 KT (92-117 KMPH)

≥ 64 KT (≥118 KMPH)

IMPACT OVER THE SEA

MSW (knot/kmph)	Impact	Action Total suspension of fishing operations		
28-33 (52-61)	Very rough seas			
34-49 (62-91)	High to very high seas	Total suspension of fishing operations		
50-63 (92-117) Very high seas		Total suspension of fishing operations		
≥ 64 (≥118)	Phenomenal	Total suspension of fishing operations		



STORM SURGE GUIDANCE FROM INCOIS BASED ON 0530 HRS IST OBSERVATIONS

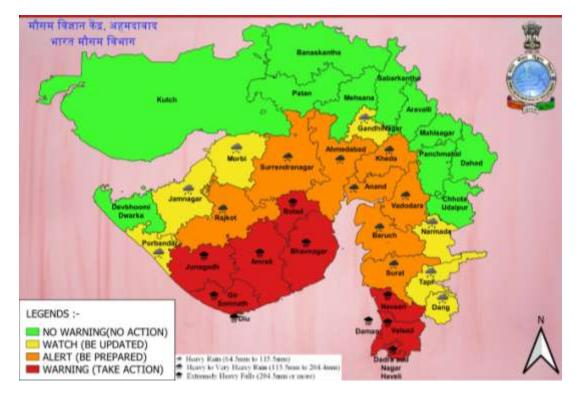
STORM SURGE HEIGHT INFORMATION:

Open with 🔻

* The below listed surge heights are over and above ast

MANDAL/TALUK	DISTRICT	STATE / UNION TERRITORY	NEAREST PLACE OF HABITATION	STORM SURGE (m)	EXPECTED INUNDATION EXTENT (km)
Khambhat	Anand	Gujarat	Mitli	3.0-4.5	Upto 9.15
Bhavnagar	Bhavnagar	Gujarat	Narbad	3.0-4.2	Upto 2.90
Rajula	Amreli	Gujarat	Patva	2.1-3.8	Upto 1.08
Mundra	Bhavnagar	Gujarat	Vadgam	3.5-3.7	Upto 1.36
Jafarahad	Amreli	Gujarat	Rohisa	1.9-3.5	Upto 0.23
Vagra	Bharuch	Gujarat	Harinagar	1.8-3.4	Upto 0.88
Mahuva	Bhavnagar	Gujarat	Gadhada	1.6-3.3	Upto 0.31
Talaja	Bhavnagar	Gujarat	Talaja	1.6-3.2	Upto 0.39
Bharuch	Bharuch	Gujarat	Kasva	1.9-3	Upto 0.19
Hanset Mahal	Bharuch	Gujarat	Kantiyajal	1.7-3	Upto 4.41
Olpad	Surat.	Gujarat	Vansva	2.1-2.7	Upto 1.16
Una	Junagadh	Gujarat	Una	0.8-2.7	Upto 0.56
Hazira	Surat	Gujarat	Hajira Ina (ina)	1.8-2.6	Upto 1.33
Chorasi	Surat	Gujarat	Bhimpor	0.8-2.5	Upto 2.31
Navsari	Navsari	Gujarat	Borsi	1.5-2.4	Upto 0.64
Gandevi	Navsari	Gujarat	Mendhar	1.9-2.1	Upto 1.26
Valsad	Valsad	Gujarat	Malvan	1.6-2.1	Upto 0.51
Daman	Daman	Duman and Diu	Daman	1.4-1.8	Upto 0.12
Umargam	Valsad	Gujarat	Umargam	1.6-1.7	Upto 0.21
Dahanu	Palghar	Maharashtra	Narpad	0.7-1.5	Upto 1.05
Palghar	Palghar	Maharashtra	Akkarputti	0.5-1.2	Upto 0.75
Diu	Diu	Duman and Diu	Diu	0.9-1.1	Upto 0.32
Vasai	Palghar	Maharashtra	Jalsar	0.6-1.1	Upto 1.13
Wada	Thane	Maharashtra	Juchandra	1.1-1.1	Upto 0.21
Borsad	Anand	Gujarat	Tithor	1.4-1.5	Upto 0.52
Alibag	Raigarh	Maharashtra	Ranjankhar Davali	0.3-0.9	Upto 1.90
Bombay	Mumbai City	Maharashtra	Greater Bombay	0.7-0.9	Nil
Kodinar	Gir Somnath	Gujarat.	Chhara	0.4-0.8	Upto 0.32
Panvel	Raigarh	Maharashtra	Gavhan	0.7-0.8	Upto 0.72
Uran	Raigath	Maharashtra	Jasai	0.7-0.8	Upto 2.40
Murud	Raigarh	Maharashtra	Borti	0.5-0.7	Upto 0.21
Dapoli	Ratnagiri	Maharashtra	Tadachakond	0.4-0.5	Upto 0.11
Mandangarh	Ratnagiri	Maharashtra	Danda	0.4-0.5	Nil

HEAVY RAINFALL WARNING FOR GUJARAT STATE TILL 0830 HOURS IST OF 18TH MAY



HEAVY RAINFALL WARNING FOR GUJARAT STATE FROM 0830 HOURS IST OF 18^{TH} TO 0830 HOURS IST OF 19^{TH} MAY



WIND WARNING FOR GUJARAT STATE FROM 17^{TH} NIGHT TO 18^{TH} MAY NOON.

